# WISCONSIN DEPARTMENT OF NATURAL RESOURCES CREEL SURVEY REPORT

## **UPPER CLAM LAKE**

**ASHLAND COUNTY** 

2018-2019



**Treaty Fisheries Publication** 

**March 2019** 

### INTRODUCTION

The Wisconsin Department of Natural Resources regularly conducts fishery surveys of area lakes and reservoirs to gather information on species composition, population size, reproductive success, size/age distribution, and growth rates. The information from the netting and electrofishing surveys helps the WDNR determine the best management practices for that body of water. Another important aspect of a fishery is the amount of harvest that is occurring on the lake. This information is collected by creel census or creel survey.

On lakes in the Ceded Territory of Wisconsin, harvest of fish is divided between sport anglers and the six Chippewa tribal bands. The six Chippewa tribal bands harvest fish under rights governed by federal treaties of 1837 and 1842. Most tribal fish harvest is done by spearing during a short period of time in the spring. All speared fish are individually counted by tribal creel clerks, allowing for a complete "census" of the tribal fish harvest in the spring.

Information is also collected on the effects of sport angler harvest on fish populations. Because it would be impractical and costly to conduct a complete "census" of the fish harvested by sport anglers on area lakes, a creel survey is conducted to estimate the amount of fish harvested by sports anglers.

A creel survey is a sampling tool used to measure the fishing activities of the sport anglers and to estimate the amount of fish harvested on a body of water. Creel surveys are designed to have a creel clerk on a lake, work random shifts, and forty hours each week throughout the fishing season. Each month these shifts cover a sample of all the daylight hours. Creel clerks travel their lakes using a boat, snowmobile or vehicle to count and to interview anglers.

The information collected from anglers during the interview includes the species of fish being targeted, catch and harvest, lengths of harvested fish, and hours of fishing effort. Typically, only anglers that have completed their fishing trip are interviewed because it provides the most accurate information and it avoids the need to disturb anglers while they are fishing.

You may have encountered one of the DNR creel clerks on a recent fishing trip. The survey only takes a moment of your time and we appreciate your cooperation during an interview. The information collected gives the DNR valuable knowledge required for management of the fishery.

The data collected during the survey is processed by a computer program and summarized by month to calculate estimates of the total fishing pressure, fishing effort directed at each species, catch and harvest rates, and the number of fish caught and harvested.

This creel survey report will provide you with four types of estimated information for this body of water:

- 1. Overall fishing pressure
- 2. Fishing effort directed at each species
- 3. Catch and harvest rates
- 4. Numbers of fish caught and harvested.

Also included in this report are physical information about the lake, discussion of results of this survey and detailed summaries by species.

# GENERAL LAKE INFORMATION

#### Location

Upper Clam Lake is in the town of Clam Lake, Ashland County. The public boat landing is located off State Hwy 77.

### **Physical Characteristics**

Upper Clam Lake is a 168- acre moderately clear drainage lake with a mean depth of 11 feet.

### **Seasons Surveyed**

An open water creel survey was conducted from opening day of gamefish season on May 5, 2018 and ran through the end of October. Winter creel was conducted from December 1<sup>st</sup> through the close of the gamefish season on March 3, 2019.

### **Harvest Regulations**

The following seasons, daily bag limits, and length limits were in place on this lake in 2018-2019:

Species	Season	Bag Limit	Min. Size
Walleye	5/05-3/03	3	*15"
Largemouth Bass	5/05-3/03	5	14"
Smallmouth Bass	5/05-3/03**	1	14"
Muskellunge	5/26-11/30	1	40"
Northern Pike	5/05-3/03	5	none
Panfish	all year	25	none

<sup>\*</sup>Walleye 15" minimum, 20-24" protected slot, only 1>24". \*\*SMB Catch and Release Only 5/5-6/15

# SPECIES CATCH AND HARVEST INFORMATION

Angling information is summarized on a single page for each species. If a page for a species is not present in this section, it is because no one reported fishing for that

species and/or none were caught. Each species page has up to five graphs covering the following:

#### FIGURE 1

## ESTIMATED DIRECTED FISHING EFFORT

Total calculated number of hours during each month that anglers spent fishing for this species.

#### FIGURE 2

# ESTIMATED DIRECTED ANGLER CATCH AND HARVEST RATES

Calculated number of hours it takes an angler to catch or harvest a fish of this species. Only information from anglers who were **specifically** targeting this species is reported here.

#### FIGURE 3

## ESTIMATED TOTAL ANGLER CATCH AND HARVEST

Calculated number of fish of this species caught or harvested by all anglers. This estimate also includes **incidental** catch and harvest of fish by anglers that were not specifically targeting this species.

#### FIGURE 4

### LENGTH DISTRIBUTION OF HARVESTED FISH MEASURED BY CLERK

All fish of this species measured by the clerk during the entire creel survey season.

#### FIGURE 5

## AVERAGE LENGTH AND LARGEST FISH HARVESTED

Average length and the largest fish of this species harvested each month. Only those fish measured by the creel clerk are reported here.

### **Seasonal Angler Effort Summary**

The table provides a summary by month of the total angler hours and total angler hours per acre. Also, the table compares county average and ceded territory average to current survey results.

### **ACKNOWLEDGEMENTS**

The completion of this survey was possible because of the efforts of the following Treaty Assessment Staff: Gene Hatzenbeler, Todd Brecka, Misty Rood, Jill Sunderland, Bill Sobaski, Jake Jacobson and Gina Winther. We would especially like to recognize the efforts of our creel clerk Donna Sorensen who collected the angler interviews.

The Department would like to thank Bud Rubeck and the Clam Lake Community Club. They generously allowed the department to keep a boat at their property during this survey.

We would also like to thank all the anglers who took the time to offer information about their fishing trip to the survey clerk. Without your cooperation this survey would not have been possible.

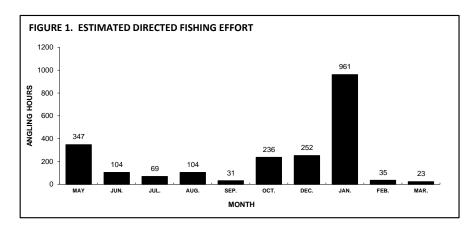
Additional copies of this report and those covering other local lakes can be obtained from the Treaty Fisheries Biologist in Spooner or WDNR Webpage.


Questions about the report can be directed to Gene Hatzenbeler WDNR Spooner Office 810 W. Maple Street Spooner, WI 54801

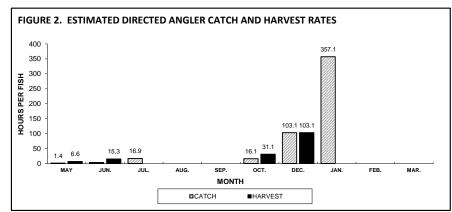
Phone: (715)635-4164

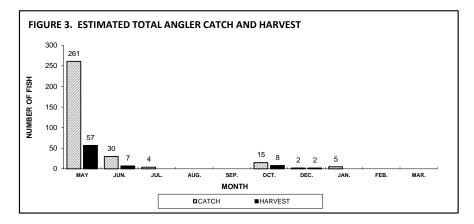
Email: Gene.Hatzenbeler@Wisconson.gov

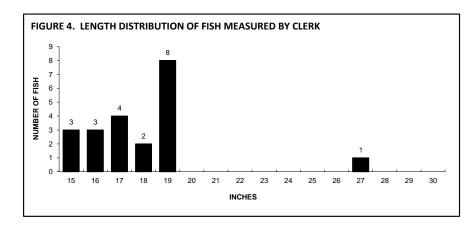
### **WALLEYE**

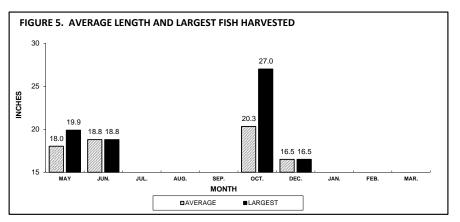




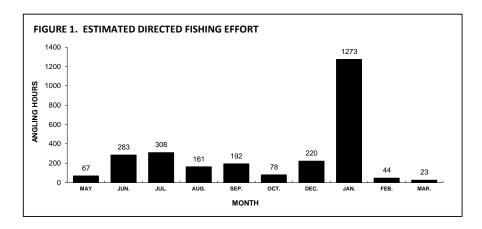





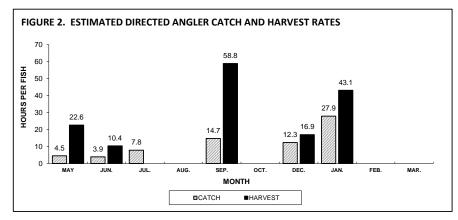


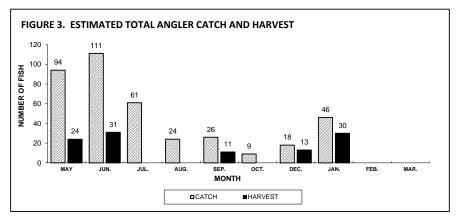


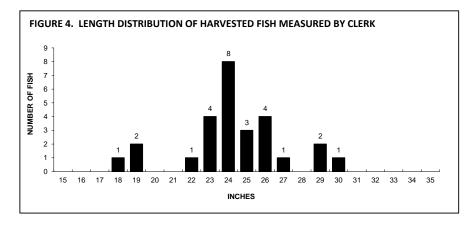
### **NORTHERN PIKE**

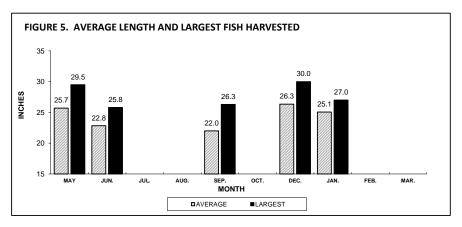




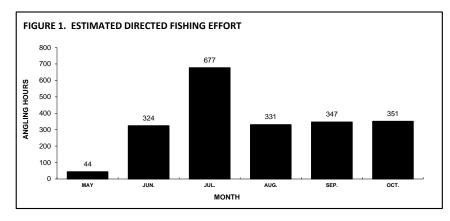





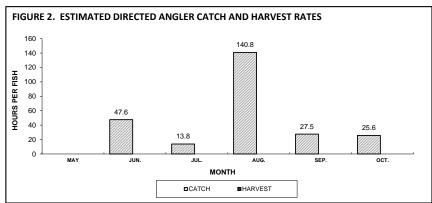


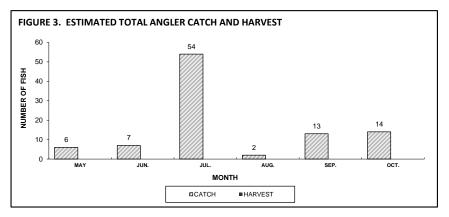


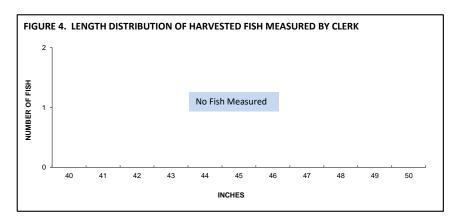
### **MUSKELLUNGE**

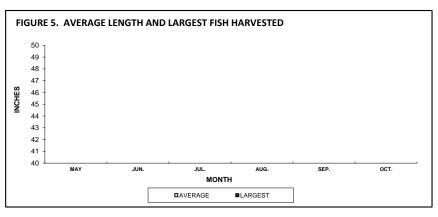




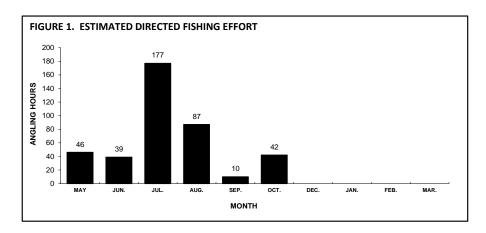





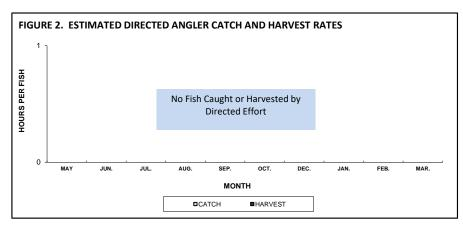


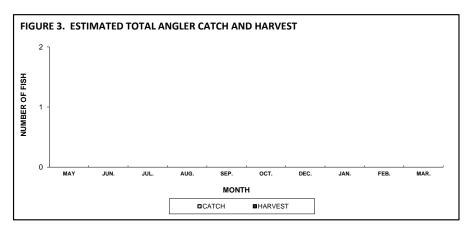


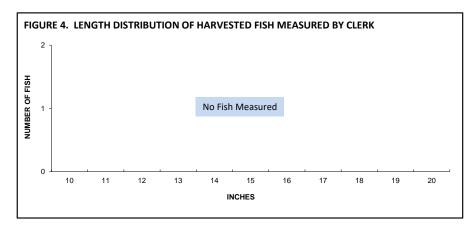
## **SMALLMOUTH BASS**

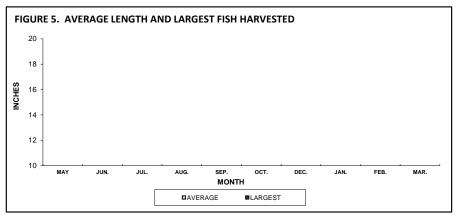




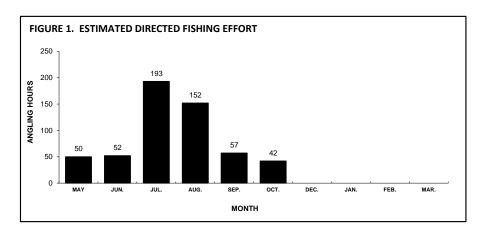





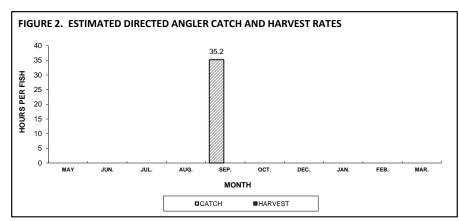


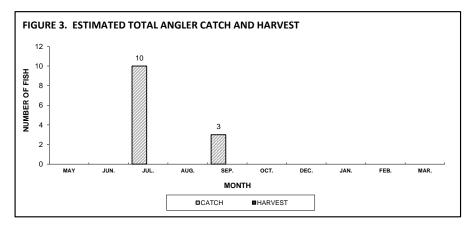


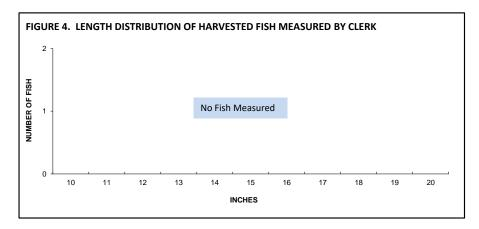
## LARGEMOUTH BASS

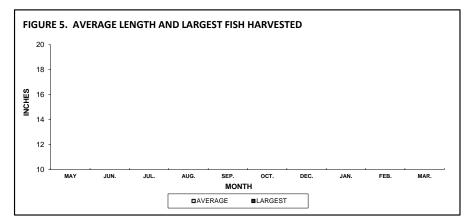




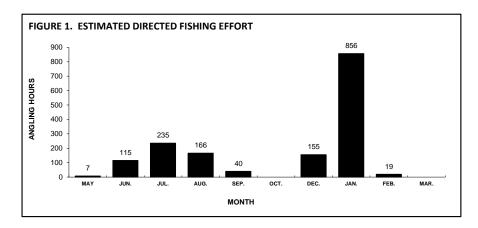





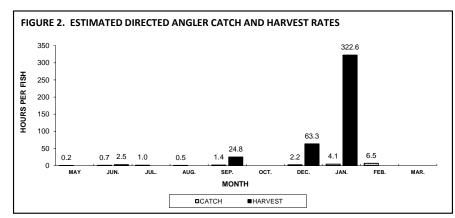


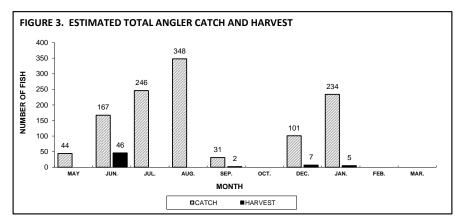


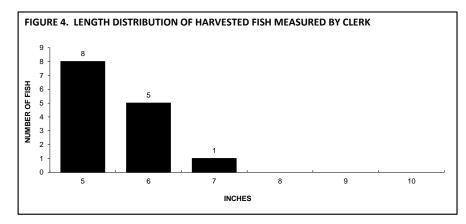
## **BLUEGILL**

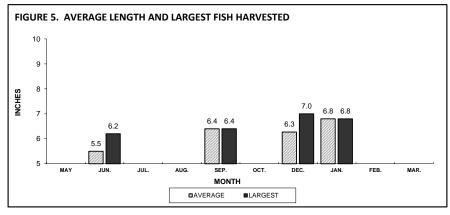




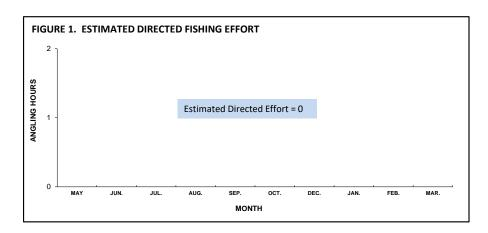





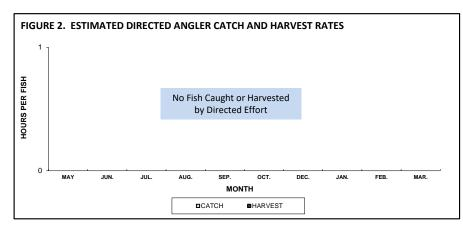


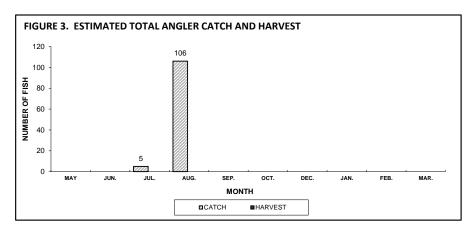


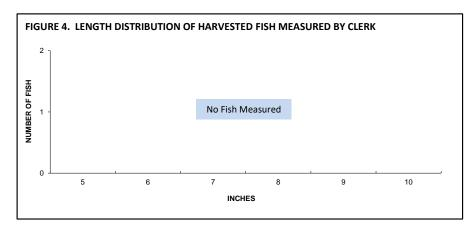
## **PUMPKINSEED**

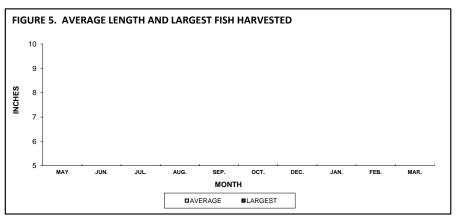




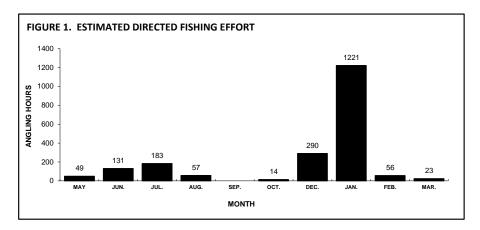





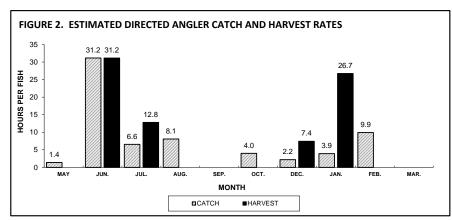


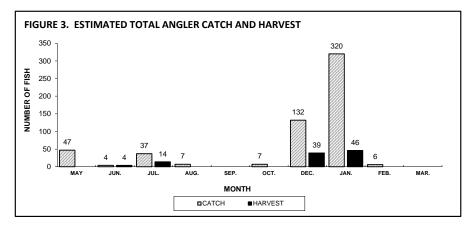


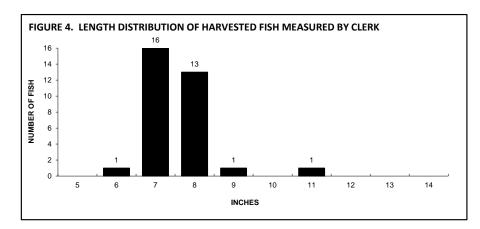
### **BLACK CRAPPIE**

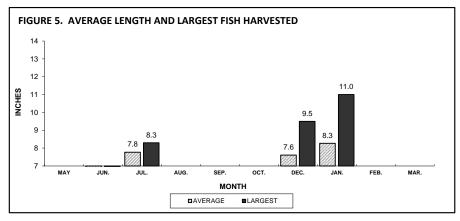




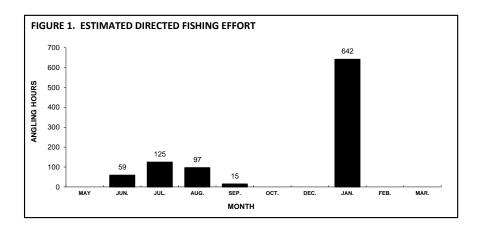





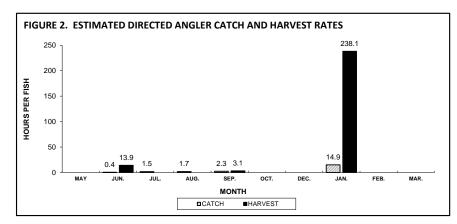


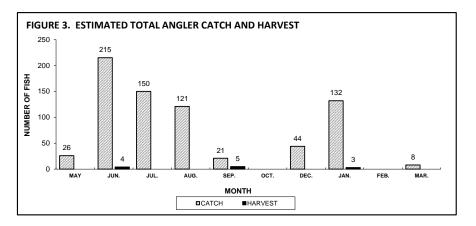


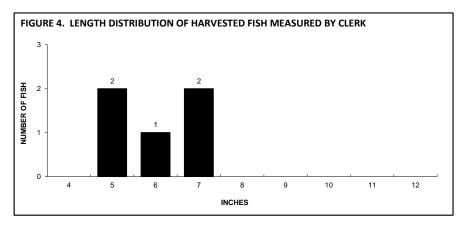
### **YELLOW PERCH**

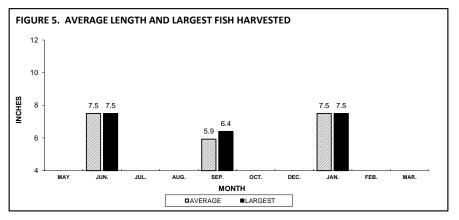




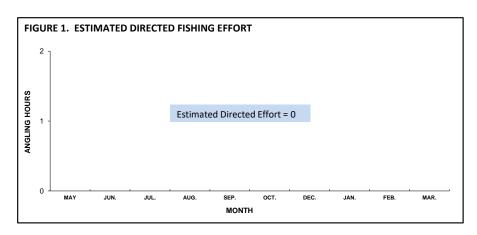





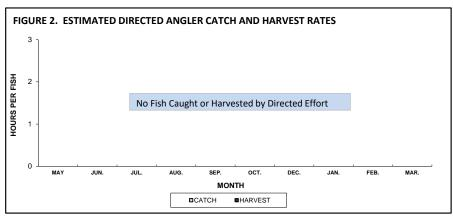


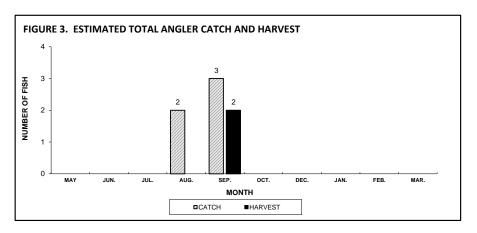


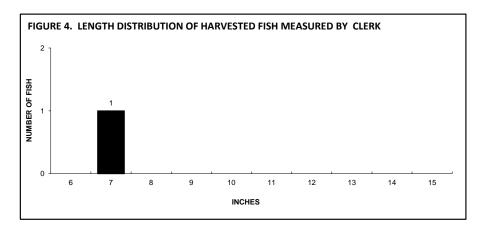
## **ROCK BASS**

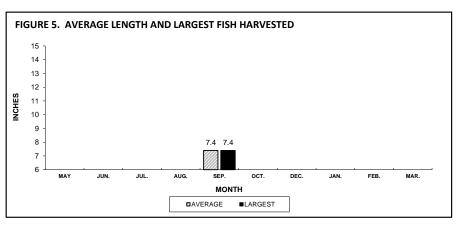






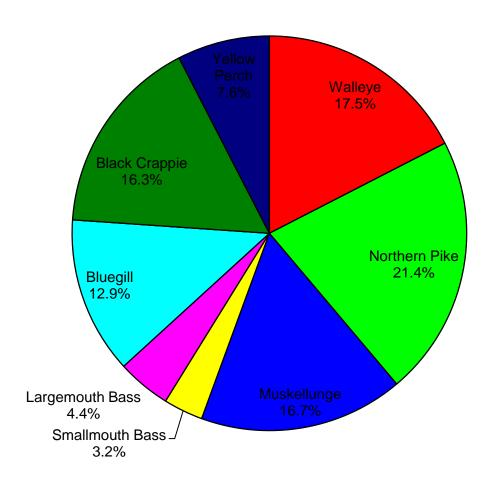






## TOTAL ANNUAL ANGLER DIRECTED EFFORT BY SPECIES Upper Clam Lake 2018-19

This graph illustrates the percentage of time that anglers spent fishing for each species during the entire creel survey. The percentages are based on the species of fish anglers told the clerk they were fishing for, not what they actually caught. If a particular species is not present in the graph it is because no one reported they were fishing for that species.



# SEASONAL ANGLER EFFORT SUMMARY 2018-19

Estimated angler fishing effort on Upper Clam Lake for each month surveyed and by season(Summer and Winter).

Month	Number of Angler Party Interviews	Total Angler Hours	Total Angler Hours/Acre	Ashland County Average Hours/Acre	Ceded Territory Average Hours/Acre
May	28	496	3.0	2.5	5.1
June	31	670	4.0	3.6	6.4
July	58	1060	6.4	3.9	6.9
August	38	618	3.7	2.6	5.4
September	30	488	2.9	1.7	3.3
October	17	435	2.6	1.0	1.5
December	13	355	2.1	0.2	1.1
January	24	1409	8.5	1.3	1.6
February	4	94	0.6	1.1	1.5
March	2	23	0.1	0.0	0.2
*Summer Total	202	3768	22.7	15.3	28.6
*Winter Total	43	1881	11.3	2.7	4.4
Grand Total	245	5649	34.0	17.9	33.0

<sup>\*&</sup>quot;Summer" is May-October; "Winter" is December-March

**Number of Angler Party Interviews** is the number of groups of anglers interviewed by the creel clerk. A party is considered the members of a group who fish together in the same boat, ice shanty, or from shore. The clerk fills out one interview form for each group of anglers. The number of individual anglers actually contacted by the clerk is usually much greater than the number of groups listed in this table since most groups consist of more than one angler.

**Total Angler Hours** is the estimated total number of hours that anglers spent fishing on this lake during each month surveyed.

**Total Angler Hours/Acre** is the total angler hours divided by the area of the lake in acres. This is useful if you wish to compare effort on this lake to others.

**County Average Hours/Acre** is the average angler effort in hours per acre for county lakes that have been surveyed since 1990. This value can be useful in comparisons as well.

**Ceded Territory Average Hours/Acre** is the average angler effort in hours per acre for inland lakes in the ceded territory surveyed between 1990 and 2013. This value can be used to compare this lake to other lakes in the ceded territory.

<sup>\*</sup>March includes only data collected to the end of the gamefish season.

### **CREEL SURVEY HISTORY/SYNOPSIS**

UPPER CLAM LAKE, ASHLAND COUNTY

CREEL YEAR: 2018-19

				SPECIFIC		SPECIFIC	MEAN
	DIRECTED			CATCH		HARVEST	LENGTH OF
	EFFORT	PERCENT	TOTAL	RATE	TOTAL	RATE	HARVESTED
SPECIES	(Hours)	OF TOTAL	CATCH	(Hrs/Fish)	HARVEST	(Hrs/Fish)	FISH
Walleye	2162	17.5%	317	7.2	74	31.3	18.3
Northern Pike	2649	21.4%	389	13.0	109	34.8	24.6
Muskellunge	2074	16.7%	102	24.6	0	NA	NA
Smallmouth Bass	401	3.2%	0	NA	0	NA	NA
Largemouth Bass	546	4.4%	13	333.3	0	NA	NA
Bluegill	1593	12.9%	1171	1.4	60	30.0	5.9
Pumpkinseed	0	0.0%	111	NA	0	NA	NA
Black Crappie	2024	16.3%	560	3.8	103	19.6	7.9
Yellow Perch	938	7.6%	717	2.7	12	79.4	6.6
Rock Bass	0	0.0%	5	NA	2	NA	7.4